ARCADIA URBAN GREENWAY

GLENN ST. TO GOLF LINKS ROAD













CITY OF TUCSON URBAN GREENWAY NETWORK



PROCESS

- AERIAL ANALYSIS
 - CONCEPTUAL ROUTE
- SITE VISIT
 - GROUND-TRUTHED ALIGNMENT
- COORDINATION WITH PUBLIC AGENCIES/PRIVATE STAKEHOLDERS; PUBLIC INVOLVEMENT
 - FINAL MASTER PLAN





PARKS

- ON ROUTE
 - RILLITO RIVER PARK
 - ALAMO WASH PARK
 - PINECREST PARK
 - Swanway Park
 - 20-30 Park
 - WILSHIRE PARK
 - Mesa Village Park

- NEAR ROUTE
 - FT. LOWELL PARK
 - FREEDOM PARK





SCHOOLS

- On Route
 - RINCON HIGH
 - VAIL MIDDLE SCHOOL
 - CORBETT ELEMENTARY

- NEAR ROUTE
 - FT. LOWELL ELEMENTARY
 - ST. CYRIL
 - DUFFY ELEMENTARY
 - ST. JOSEPH





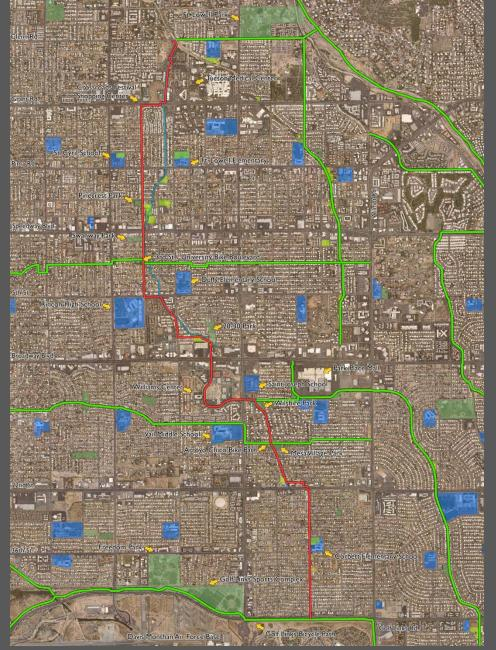
OTHER DESTINATIONS

- ON ROUTE
 - TMC
 - CROSSROADS FESTIVAL
 SHOPPING AREA
 - THE ART INSTITUTE
 - OREGANO'S
 - TARGET
 - WILLIAMS CENTER
 - SAUCE/PEI WEI
 - Davis-Monthan AirBase

- NEAR ROUTE
 - SUMMIT HUT
 - CHAR'S THAI
 - IHOP
 - FED-EX KINKO'S
 - DRY CREEK OUTFITTERS
 - Park Mall















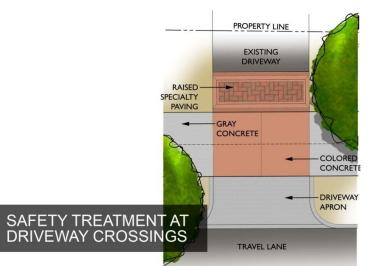


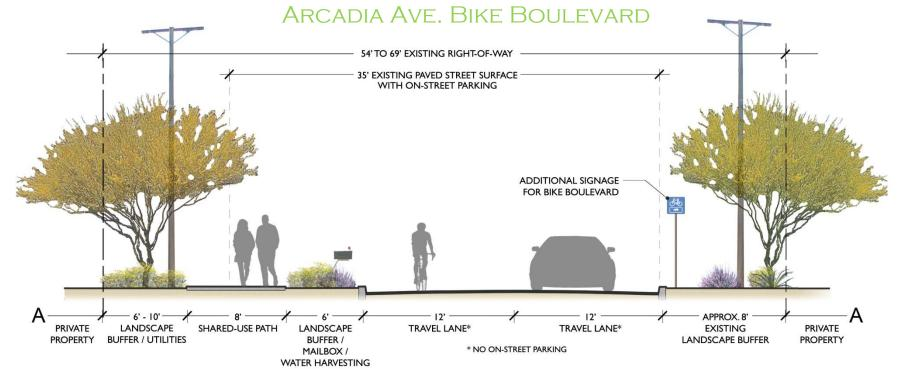































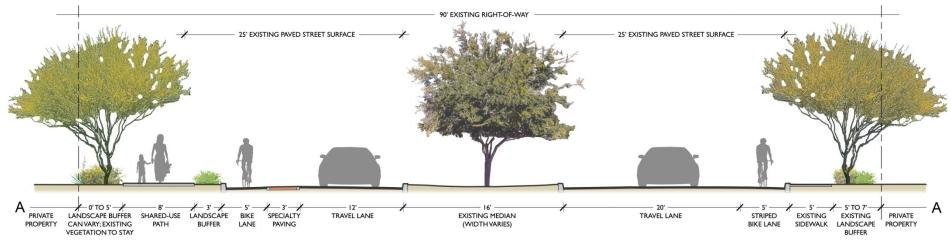














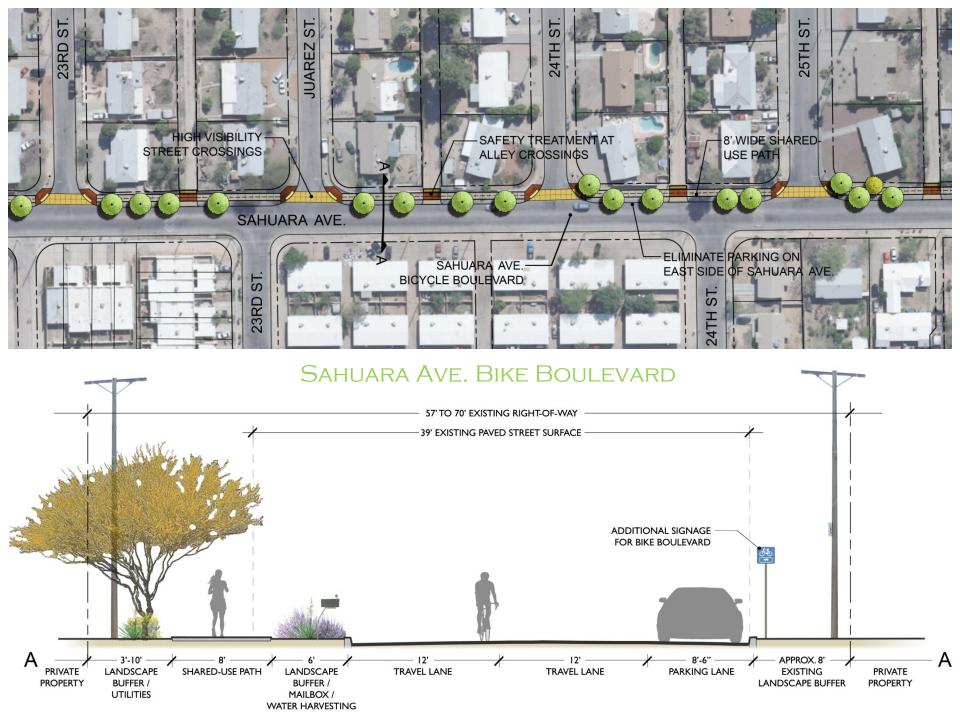














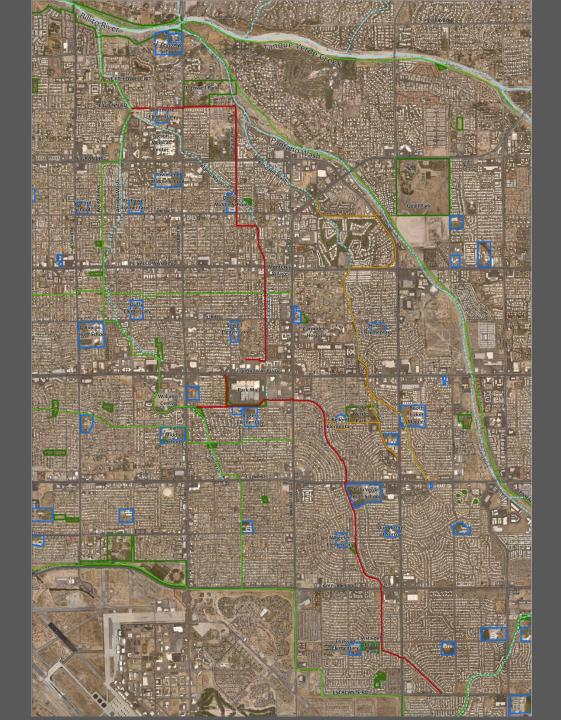


















CITY OF TUCSON URBAN GREENWAY NETWORK

